
#### MAIN STREET NORTH

# PART 5.0 APPLICATION PROCESSING

- Introduction 5.1
- 5.2 **General Approach**
- 5.3 Structure
- 5.4 When A Development Permit is Required
- 5.5 **Application Processing**
- 5.6 **Density and Height Increases**
- **Submission Requirements** 5.7
- **Processing Requirements** 5.8
- Parkland Dedication 5.9
- 5.10 Security Reductions and Release



### PART 5.0 APPLICATION PROCESSING

#### 5.1 Introduction

This Section sets out the processing requirements for a development permit application in the Main Street North Development Permit System Area.

#### 5.2 General Approach

The intent of the Main Street North Development Permit System Area is to integrate the planning policy framework (goals and objectives), development regulations, and application processing, such that all aspects of the planning and development structure are coordinated and work towards the same end.

The overall aim and intent is to balance development controls with the streamlining of approval processes in an effort to support the ongoing redevelopment and revitalization of Main Street North. Therefore, the application and development type is matched with the processing requirements such that less complicated proposals are not required to go through the same process as a more extensive project. A simple application will go through a simplified process, have less submission requirements and lesser fees than a complicated application. As such, the processing requirements are intended to assist in the revitalization of the area, by ensuring that application review and processing is not overly onerous. Balance is sought to ensure that submissions are still sufficient to appropriately address important land use planning and site design issues and that important objectives such as the physical improvement of the area from a streetscape and landscape perspective are also achieved.

#### 5.3 Structure

Section 5.4 establishes when a development permit is required, while Section 5.5 establishes the approval criteria, and the general procedures for the review of a development permit application.

Table 5.1 sets out the standard submission requirements, potential submission requirements, fees, process type, standard and potential conditions, level of approval, need for conditions, securities and agreements. It is the primary reference to how an application will proceed. Appendix 1 identifies:


- the supporting studies, plans and materials that may be required in conjunction with a development permit application.
- what shall be contained on each plan.
- the fees related to each application type.


#### 5.4 When A Development Permit is Required

#### 5.4.1.

A Development Permit is required when it is proposed to:

- a. Undertake a use or development subject to the provisions of Chapter 1, Section 5.1 (General Provisions Applying to DPS Areas) of this by-law;
- Remove one or more trees that have a caliper of 0.15 metres at a height of 1.37 metres from the base of the tree;
- c. Change the building materials used on any wall facing a street;





- d. Modify the architectural style of an existing building;
- e. Install a deck, porch, or patio for a commercial use, between a main wall and the street;
- Change the use of the land to a restaurant, ref. ligious institution or other institutional use, day nursery, private recreational use such as a banquet hall, private club and children's or senior's activity centre;
- Change the use of the land from office to retail;
- Change the use of all or part of a non-residential building to residential;
- Convert all or a portion of a residential use into a i. non-residential use(s);
- When only a variance is required to a regulation under Part 4.0; and,
- Recognize an approval of the Committee of Adk. justment that is in the process of satisfying its conditions at the time the DPS came into force.

#### Exceptions 5.4.2.

a. For the purpose of the Main Street North DPS area, Section 5.1(a)-4 of Chapter 1: General Provisions shall not apply for single-detached and semi-detached residential uses.

#### 5.5 **Application Processing**

A development permit application will go through three general stages of processing: pre-application, application submission and review, conditions and approvals. (Refer also to Table 5-1 for application classification and processing requirements).

#### 5.5.1. Pre-application

In order to ensure that submissions are complete and general expectations in relation to a development proposal are understood by the potential applicant, preliminary discussions with the City of Brampton are strongly encouraged. Such pre-consultation may take the form of informal discussions with the City or for more complex proposals, a formal Pre-Consultation submission in accordance with Section 5.31 of the Official Plan.

A proposal will first be assessed to determine which category in Table 5-1 is applicable. This will establish the application type and fees and standard submission requirements. The other required submissions will be determined as well. Additional requirements may be identified through the processing of the application itself.

Once this has been established the applicant can make a formal development permit application.

#### 5.5.2. Application Review

After receipt, the application is first reviewed for completeness. If not complete, the application will not be accepted.

Once an application is accepted, it is circulated in accordance with the particular process for that application type.

Once all comments are received, a staff report is then prepared by the Planner and issued to the applicant. This report will identify any required changes to the drawings, and further submissions of technical reports and whether other additional information is required. The requested plans and/or information are to be submitted based on the Staff Report. Once the issues are resolved, the application can move forward to the approval stage.

# 5.5.3. Development Permit Approval Criteria

The approval of any development requiring a Development Permit pursuant to Part 5.4 of this Section of the By-law may be considered provided:


- a. The proposed development supports the further intensification and use of the lands within the DPS area and its transformation into a mixed use area;
- b. The character and stability of existing and wellestablished residential neighbourhoods in the vicinity of the DPS area is maintained;
- c. The proposed development is compatible, in terms of built form, use of materials and colour, with the historic character of adjacent buildings and neighbourhoods;
- d. The proposed development assists in defining Main Street by buildings and/or public spaces, where the proposal is located on Main Street;
- e. Any existing built heritage resources are retained wherever possible to provide continuity between the past and the present;
- f. If an addition to a heritage building is proposed, that it is undertaken in a manner that is consistent and compatible with the character and scale of the existing building in terms of built form and building design, use of materials and colour;
- g. The proposed development facilitates a more efficient use of urban land and the establishment of human scale pedestrian environment;
- h. The proposed development will have a built form and facade relationship to the street that is con-

sistent with other buildings on the same side of the street;

- . As many of the existing mature and healthy trees on site are retained as possible and appropriate landscaping added to enhance the aesthetics of the site;
- Appropriate measures are undertaken to maximize the infiltration of stormwater into the ground;
- k. That the policies set out in Part 3.0 of this By-law are met;
- I. That the regulations which are specific to a use or a development standard as set out in Part 4.0 of this By-law are met;
- m. That the site development standards and guidelines including Section 6.0: Urban Design Guidelines, and the City-wide Development Design Guidelines, as established by the City and as applicable to the subject lands are met; and,
- n. That the site proposal is in accordance with the policies of the City's Official Plan.

#### 5.5.4. Variances

The Development Permit System district permissions, requirements and restrictions may be varied in accordance with the provisions of this by-law. Approval of the variance is established through the approval of the applicable development permit and is recorded within the approval documents. The report will identify any variances and whether they are supportable. For the Main Street North DPS Area, variances are dealt with through the Development Permit process. Approval by the Committee of Adjustment is not required. The provisions of the Development Permit Bylaw as a whole cannot be varied by way of application to the Committee of Adjustment.





The Regulation Matrix in Part 4.0 establishes those provisions that may be varied and the criteria against which any such variance is to be assessed as well as those provisions that may not be varied.

- Within the Regulation Matrix set out in Section 4.3, Sub-sections 4.3.1, 4.3.2, 4.3.3, 4.3.4. a and b, 4.3.6. b, those provisions that may be varied are indicated under each section.
- b. Section 4.3.4: Landscaping and Streetscape Standards (Subsections C, D), Section 4.3.5: Built Form Design Standards, Section 4.3.6: Sustainable Development Standards (Subsections A, C, D), Section 4.3.7: Access Management set out general development principles and are not subject to variance.
- c. The other applicable General Provisions applying to all DPS areas set out in Chapter 1.0 may be varied subject to the criteria set out under Section 5.5.4.
- d. The following provisions may not be varied. The existing requirements have built-in flexibility or are site-specific provisions, when compared to the parent by-law requirements, or are not suitable to be varied given the goals and objectives for the Main Street North DPS:
  - i. Prohibited Uses (subject to the exception noted in the regulations)
  - ii. Outside Storage
  - iii. Screening of Mechanical Equipment
  - iv. Loading Spaces and Waste Disposal
- e. Where variances are permitted, they shall be assessed against the following criteria:
  - i. That the criteria under Section 5.5.3, as applicable are achieved;
  - ii. That it maintains the general purpose

and intent of the Official Plan;

- iii. That it maintains the general purpose and intent of the DPS regulations set out under Part 4.0;
- iv. That the variance is desirable for the appropriate development of the land; and,
- v. That the variance is minor in nature.
- f. Variances shall be permitted only in the ranges provided if so indicated under Part 4.0: Regulations.

# 5.5.5. Severances, Easements, Lot Creation

Severances, lot creation, easements and other matters related to Section 50 of the Planning Act are still subject to the provisions of subdivision control and/ or consent as per standard City processes.

#### 5.5.6. Discretionary Uses

Discretionary uses where identified are only permitted when the specific criteria are met to the City's satisfaction.

#### 5.5.7. Public Involvement

A DPS is considered a "policy forward" approach, where the policies are developed upfront in consultation with the community and then approved. Once in place, no further public consultation is required in conjunction with the review of the Development Permit. In the Main Street North DPS, there is no requirement for public notice and involvement in the review of a DP application, as a significant amount of opportunity for public consultation was provided in the development stages of DPS area. However, there may be instances where informal public meet-

ings or open house sessions with respect to a particular application may be sought.

# 5.5.8. Application Approval and Conditions

Once the review is complete, approvals may be issued. It is noted that if any matters are not resolved, the City will not issue an approval. The applicant has the right to appeal a development permit application if an approval is not obtained within 45 days of submitting a complete application. The City may refuse to approve an application.

#### 5.5.9. Approval in Principle

The City approval may involve a number of options. The City may approve a permit with no conditions. The City may issue an approval and require that conditions be met prior to issuing a development permit, which may or may not have conditions attached to it. The City may also issue a development permit with conditions.

The approach to the approval phase of an application will vary based on the complexity and type of the application itself. For instance, a façade review will likely involve an approval, issuance of permit and release of stamped plans, an agreement would likely not be required. For a typical development, an approval would involve the City issuing a decision approving the application in principle, requiring signing of agreement and posting of securities and payment of required financial contributions before a permit is issued. The agreement and permit may contain additional conditions. Once the agreement is signed, securities posted and financial contributions paid, the City will then issue the permit and release the plans.

#### **5.5.10.** Development Permit Conditions

The approval of any development requiring a Devel-

opment Permit pursuant to Section 5.4 of this By-law may be subject to one or more of the following conditions:


- a. fulfil any general conditions as set out in Chapter 1.0, Section 5.2.
- b. dedicate lands to the City of Brampton to provide a continuous 26 metre right-of-way along Main Street in the DPS area;
- c. enhance the façade of any existing buildings in a manner that complements and is compatible with the character of adjacent development;
- d. use building materials and colours that are compatible with the character of existing buildings fronting on Main Street; and,
- e. provide services and matters in exchange for a specified height or density of development as set out in this by-law.

#### 5.5.11. Approval Authority

Council delegates its authority outlined in Chapter 1, Section 5.6 of the Development Permit System Bylaw to a Director in the City's Planning, Planning & Infrastructure Services Department with respect to the Main Street North Development Permit System Area. Council's authority supersedes any authority delegated pursuant to this section and Council may exercise its authority pursuant to Planning Act Regulation 608/06 as Council deems appropriate.

#### 5.5.12. Notice

In accordance with Planning Act requirements, notice of the decision must be issued to the applicant, and those agencies (and members of the public in the sit-



December 2015



uation where such is involved) which request notice of the decision. This is to be issued within 15 days of the date of decision.

#### 5.5.13. Permit Issuance

The issuance of a Development Permit is the final step in the process. This permit is required before a Building Permit can be issued. An example of a Development Permit is found in Appendix 1. It will set out the list of the approved plans, securities, and name and date of agreement.

It can also include conditions as part of the permit that would need to be fulfilled to avoid being in violation of the Permit itself.

#### 5.5.14. Amendments to Development Permits and Pre-Existing Site Plan Agreements

Amendments may be made to approved Development Permits, Development Permit Agreements and pre-existing approved site plans and site plan agreements within the DPS area in accordance with Table 5.1.

#### 5.5.15. Approved Informal Site Plans

Site plans approved in conjunction with a minor variance application for lands within the Main Street North DPS Area shall be considered an approved plan under the DPS. Changes to that plan will be undertaken by way of a development permit. This applies to variances approved after January 1,2008.

#### 5.5.16. Transition Approval

There are some properties which received an approval by the Committee of Adjustment for a use, subjected to finalizing conditions, including an appro-

priate site plan. To recognize the existing approval and avoid extra costs and work by the requirements for a Development Permit, a special Transition Approval provision is provided.

The City will recognize this approval by way of an approval of a special "Transition Approval" development permit under this By-law. The following is required:

- a. The applicant will have a valid variance where conditions have not lapsed prior to the by-law coming into force.
- b. The conditions and requirements of the variance will be maintained.
- c. The owner will be required to make an application for a DP.
- d. In accordance with Table 5-1, no fee payment will be required.
- e. Any change beyond that set out in the approval conditions would be subject to the requirements of the DP by-law.
- f. Approval conditions may be appealed to the Development Permit.

### 5.6 Density and Height Increases

The City may consider the exchange of height and/ or density for the provisions of facilities, services and other matters in accordance with the Downtown Brampton Secondary Plan (SP 7) and Planning Act requirements

#### 5.7 Submission Requirements

#### 5.7.1. General

Submission process requirements are outlined in Table 5-1.

- 5.7.1.1. The Development Permit application process is administered by the Planning & Infrastructure Services Department and applications shall be submitted directly to this Department. Please note that development permit approval is only a pre-requisite to an application for a building permit. It is therefore recommended that the applicant contact the Building Department with respect to their requirements for the issuance of a building permit.
- 5.7.1.2. The following items are required in order to apply for development permit approval:
  - Legal description of the subject property;
  - The owners of the subject property;
  - Completed application form;
  - Recent property survey prepared by an Ontario Land Surveyor, if requested;
  - Copies of the required set of plans based on review type; and,
  - Non-refundable application fee.
- 5.7.1.3. The Planning & Infrastructure Services Department will receive copies of the development permit application and circulate to internal divisions and external agencies with requirements. Table A1-3 in Appendix sets out the review team that is typically involved in the review of the various application types.
- 5.7.1.4. Applications will be initially reviewed by a

Team meeting.


- 5.7.1.5. The comments from the Development Permit review team are compiled by the project planner and are forwarded to the applicant.
- 5.7.1.6. The applicant is required to revise the plans in accordance with staff comments.
- 5.7.1.7. As stated in the standard development permit agreement, a letter of credit may be requested by the Planning & Infrastructure Services Department to secure the full value of the proposed landscape works, secure lot grading items, site servicing, and works on the city property, among other matters.

# 5.7.2. Required Information and Quantity of Each Plan

The required information to be provided in support of an application and required quantity of each plan is provided in Appendix A.1.

#### 5.7.3. Processing Requirements

Table 5-1 sets out the standard submission requirements, potential submission requirements, fees, process type, standard and potential conditions, level of approval, need for conditions, securities and agreements. It is the primary reference to how an application will proceed. The determination of required and potential contributions are at the discretion of the City of Brampton as seen necessary to fulfill the requirements of a DP review and to achieve the goals and objectives of the Main Street North DPS. For the purpose of demonstrating compliance with the requirements of Section 4.3.3 H) -1 (Minimum Building and Tower Separation Distance), the submission of a set of plans and, if necessary, a matrix illustrating the applicable separation distances will be required in conjunction with a development permit application for land affected by this Section.



# TABLE 5-1

PROPOSAL	TYPES OF DE- VELOPMENT	STANDARD SUBMISSION	POTENTIAL	REQUIRED CONTRIBUTIONS	POTENTIAL CONTRIBUTIONS	APPLICATION PROCESS	FEES	APPROVALS:
		REQUIREMENTS	SUBMISSION RE- QUIREMENTS	(As noted in Sec- tion 4.3 under Spe- cial Provisions)	(As noted in Sec- tion 4.3 under Spe- cial Provisions)			AUTHORITY, CONDITIONS and AGREEMENTS
A. General Provision	ns: Reference (Section	n 5.1 of the General P	rovisions for DPS Are	eas)				
a) Construct, erect or place one or more buildings or structures on a lot	Any new buildings or complete rede- velopment of site.	<ol> <li>Comprehensive development plan</li> <li>Full site plan submission (site plan, grading plan, elevations, land- scape plan</li> <li>Supporting tech- nical studies and materials (as may be deemed neces- sary to complete review)*</li> </ol>		<ul> <li>Dedication of right-of-way</li> <li>Landscape &amp; Streetscape re- quirements</li> <li>Sustainable de- velopment require- ments</li> <li>Access manage- ment</li> <li>Adherence to Built Form Re- quirements</li> </ul>		Standard Pro- cess**	Base DP Fee, plus fee for Residential units and/or Com- mercial gfa	<ul> <li>Development Permit</li> <li>Conditions</li> <li>Development Permit Agreement</li> <li>Delegated Approval: Director</li> </ul>
b) Increase the size of an existing building or struc- ture:				<ul> <li>Dedication of right-of-way</li> <li>Landscape &amp; Streetscape re- quirements</li> <li>Sustainable de- velopment require- ments</li> <li>Access manage- ment</li> <li>Adherence to Built Form Re- quirements</li> </ul>		Standard Pro- cess**	Base DP fee	<ul> <li>Development Permit</li> <li>Conditions</li> <li>Development Permit Agreement</li> <li>Delegated Approval: Director</li> </ul>



5-8

PROPOSAL	TYPES OF DE- VELOPMENT	STANDARD SUBMISSION	POTENTIAL	REQUIRED CONTRIBUTIONS	POTENTIAL CONTRIBUTIONS	APPLICATION PROCESS	FEES	APPROVALS:
		REQUIREMENTS	SUBMISSION RE- QUIREMENTS	(As noted in Sec- tion 4.3 under Spe- cial Provisions)	(As noted in Sec- tion 4.3 under Spe- cial Provisions)			AUTHORITY, CONDITIONS and AGREEMENTS
A. General Provisio	ons: Reference (Sectio	n 5.1 of the General P	Provisions for DPS Are	eas)				
<300m2 GFA	Building additions	1) Combined site plan***	1) Supporting technical studies and materials (as may be deemed necessary to com- plete review) such as: tree inventory, heritage assess- ment, functional servicing report*	<ul> <li>Dedication of right-of-way</li> <li>Landscape &amp; Streetscape requirements</li> <li>Sustainable de- velopment require- ments</li> <li>Access manage- ment</li> <li>Adherence to Built Form Re- quirements</li> </ul>		Limited Review**	Base DP fee	<ul> <li>Development Permit</li> <li>Conditions</li> <li>Development Permit Agreement</li> <li>Delegated Approval: Director</li> </ul>
=>300m2 GFA	Building additions	1) Full site plan submission (site plan, grading plan, elevations, land- scape plan)	<ol> <li>Combined site plan***</li> <li>Supporting technical studies and materials (as may be deemed necessary to com- plete review) such as: tree inventory, heritage assess- ment, functional servicing report*</li> </ol>	<ul> <li>Dedication of right-of-way</li> <li>Landscape &amp; Streetscape re- quirements</li> <li>Sustainable de- velopment require- ments</li> <li>Access manage- ment</li> <li>Adherence to Built Form Re- quirements</li> </ul>		Standard Pro- cess**	Base DP Fee, plus fee for Residential units and/or Com- mercial gfa	<ul> <li>Development Permit</li> <li>Conditions</li> <li>Development Permit Agreement</li> <li>Delegated Approval: Director</li> </ul>



PROPOSAL	TYPES OF DE- VELOPMENT	STANDARD SUBMISSION	POTENTIAL	REQUIRED CONTRIBUTIONS	POTENTIAL CONTRIBUTIONS	APPLICATION PROCESS	FEES	APPROVALS:
		REQUIREMENTS	SUBMISSION RE- QUIREMENTS	(As noted in Sec- tion 4.3 under Spe- cial Provisions)	(As noted in Sec- tion 4.3 under Spe- cial Provisions)			AUTHORITY, CONDITIONS and AGREEMENTS
A. General Provisio	ns: Reference (Sectio	n 5.1 of the General F	Provisions for DPS Are	eas)				
c) Establish ad- ditional parking spaces	Addition of two or more parking spaces	1) Combined site plan***	1) Supporting technical studies and materials (as may be deemed necessary to com- plete review) such as: tree inventory, functional servicing report*	• Access manage- ment	<ul> <li>Dedication of right-of-way</li> <li>Landscape &amp; Streetscape re- quirements</li> <li>Sustainable de- velopment require- ments</li> </ul>	Limited Review**	Base DP fee	<ul> <li>Development Permit</li> <li>Conditions</li> <li>Development Permit Agreement</li> <li>Delegated Approval: Director</li> </ul>
d) Establish driveways or modify driveways for motor vehicle access <sup>(1)</sup>		1) Combined site plan***	1) Supporting technical studies and materials (as may be deemed necessary to com- plete review) such as: tree inventory, functional servicing report*	<ul> <li>Dedication of right-of-way</li> <li>Sustainable de- velopment require- ments</li> <li>Access manage- ment</li> </ul>	Landscape & Streetscape re- quirements	Limited Review**	Base DP fee	<ul> <li>Development Permit\</li> <li>Conditions</li> <li>Development Permit Agreement</li> <li>Delegated Approval: Director</li> </ul>
e) Alter the grade of the land and/or place or dump fill on the land		1) Combined site plan***	1) Supporting technical studies and materials (as may be deemed necessary to com- plete review) such as: tree inventory, functional servicing report*	<ul> <li>Sustainable de- velopment require- ments</li> <li>Access manage- ment</li> </ul>		Limited Review**	Base DP fee	Development     Permit     Conditions     Development     Permit Agreement     Delegated Ap- proval: Director



<sup>(1)</sup> See exception under 5.4.2

PROPOSAL	TYPES OF DE-	STANDARD	POTENTIAL	REQUIRED	POTENTIAL	APPLICATION	FEES	APPROVALS:
	VELOPMENT	SUBMISSION REQUIREMENTS	SUBMISSION RE- QUIREMENTS	CONTRIBUTIONS (As noted in Sec- tion 4.3 under Spe- cial Provisions)	CONTRIBUTIONS (As noted in Sec- tion 4.3 under Spe- cial Provisions)	PROCESS		AUTHORITY, CONDITIONS and AGREEMENTS
A. General Provision	ns: Reference (Section	n 5.1 of the General P	rovisions for DPS Are	eas)				
f) Change from one permitted land use to another if the applicable regulations for a specific Develop- ment Permit Sys- tem area identify such change as requiring a permit;	See B below							
g) Remove vegeta- tion as further set out in the appli- cable regulations for a specific De- velopment Permit System area;								
h) undertake a matter that is sub- ject to criteria set out in the regula- tions for the appli- cable Development Permit System Area								



PROPOSAL	TYPES OF DE- VELOPMENT	STANDARD SUBMISSION	POTENTIAL	REQUIRED CONTRIBUTIONS	POTENTIAL CONTRIBUTIONS	APPLICATION PROCESS	FEES	APPROVALS:
		REQUIREMENTS	SUBMISSION RE- QUIREMENTS	(As noted in Sec- tion 4.3 under Spe- cial Provisions)	(As noted in Sec- tion 4.3 under Spe- cial Provisions)			AUTHORITY, CONDITIONS and AGREEMENTS
B. Main Street North	n Requirements: Secti	on 5.4						
a) Undertake a use or develop- ment subject to the provisions of Chapter 1 Section 5.1 (General Provi- sions applying to DPS Areas)	See A above							
b) Remove one or more trees that have a caliper of 0.15 metres at a height of 1.37 me- tres from the base of the tree	Tree removal	1) Site plan/ landscape-tree inventory plan	1) Supporting tech- nical studies and materials (as may be deemed neces- sary to complete review) such as: tree inventory and assessment*	None	Landscape & streetscape requirements	Open Space Re- view**	None	<ul> <li>Development Permit</li> <li>Conditions (including tree replacement)</li> <li>Potential Agree- ment</li> <li>Delegated Ap- proval: Director</li> </ul>
c) Change the building materials used on any wall facing a street	Façade facing or visible to the public street	1) Elevation Draw- ings	1) Material sample board	Adherence to Built Form Re- quirements	None	Façade Review**	None	<ul> <li>Development Permit</li> <li>Potential Condi- tions</li> <li>Potential Agree- ment</li> <li>Delegated Ap- proval: Director</li> </ul>



PROPOSAL	TYPES OF DE- VELOPMENT	STANDARD SUBMISSION	POTENTIAL	REQUIRED CONTRIBUTIONS	POTENTIAL CONTRIBUTIONS	APPLICATION PROCESS	FEES	APPROVALS:
		REQUIREMENTS	SUBMISSION RE- QUIREMENTS	(As noted in Sec- tion 4.3 under Spe- cial Provisions)	(As noted in Sec- tion 4.3 under Spe- cial Provisions)			AUTHORITY, CONDITIONS and AGREEMENTS
B. Main Street North	Requirements: Secti	on 5.4						
d) Modify the ar- chitectural style of an existing building		1) Elevation Draw- ings	1) Material sample board	• Adherence to Built Form Re- quirements	• Landscape & Streetscape re- quirements	Façade Review**	None	<ul> <li>Development Permit</li> <li>Potential Condi- tions</li> <li>Potential Agree- ment</li> <li>Delegated Ap- proval: Director</li> </ul>
e) Install a deck, porch or patio be- tween a main wall and the street		<ol> <li>Elevation Drawings</li> <li>Combined site plan***</li> </ol>	1) Material sample board	• Adherence to Built Form Re- quirements	<ul> <li>Dedication of right-of-way</li> <li>Landscape &amp; Streetscape re- quirements</li> <li>Sustainable de- velopment require- ments</li> <li>Access manage- ment</li> </ul>	Limited Review**	None	<ul> <li>Development Permit</li> <li>Potential Condi- tions</li> <li>Potential Agree- ment</li> <li>Delegated Ap- proval: Director</li> </ul>
f) Change the use of the land to a restaurant, reli- gious institution or other institutional use, day nursery, private recreational use such as a ban- quet hall, private club and children's or senior's activity centre		<ol> <li>Letter of In- tent****</li> <li>Combined site plan***</li> </ol>	<ol> <li>Supporting technical studies and materials (as may be deemed necessary to complete review)*</li> <li>Full site plan submission (site plan, grading plan, elevations, land- scape plan</li> </ol>	<ul> <li>Dedication of right-of-way</li> <li>Sustainable de- velopment require- ments</li> <li>Landscape &amp; Streetscape im- provements</li> <li>Adherence to Built Form Re- quirements</li> </ul>		Limited Review**	Change of Use Fee	<ul> <li>Development Permit</li> <li>Potential Condi- tions</li> <li>Potential Agree- ment</li> <li>Delegated Ap- proval: Director</li> </ul>



5-13 📢

AC

PROPOSAL	TYPES OF DE- VELOPMENT	STANDARD SUBMISSION	POTENTIAL	REQUIRED CONTRIBUTIONS	POTENTIAL CONTRIBUTIONS	APPLICATION PROCESS	FEES	APPROVALS:
		REQUIREMENTS	SUBMISSION RE- QUIREMENTS	(As noted in Sec- tion 4.3 under Spe- cial Provisions)	(As noted in Sec- tion 4.3 under Spe- cial Provisions)			AUTHORITY, CONDITIONS and AGREEMENTS
B. Main Street North	Requirements: Secti	ion 5.4						r
g) Change the use of the land from office to retail		1) Letter of In- tent****	1) Combined site plan***	• Landscape & Streetscape re- quirements	Access manage- ment	Limited Review**	Change of Use Fee	<ul> <li>Development</li> <li>Permit</li> </ul>
			2) Supporting tech- nical studies (as may be deemed	<ul> <li>Adherence to Built Form Re-</li> </ul>	<ul> <li>Dedication of right-of-way</li> </ul>			Potential Condi- tions
			necessary to com- plete review)*	quirements	<ul> <li>Sustainable de- velopment require- ments</li> </ul>			<ul> <li>Potential Agree- ment</li> </ul>
								<ul> <li>Delegated Approval: Director</li> </ul>
h) Change the use of all or part of a non-residential		1) Letter of In- tent****	1) Combined site plan***	<ul> <li>Dedication of right-of-way</li> </ul>		Limited Review**	Change of Use Fee	<ul> <li>Development</li> <li>Permit</li> </ul>
building to resi- dential			2) Elevations	<ul> <li>Sustainable de- velopment require- ments</li> </ul>				Potential Condi- tions
			3) Supporting tech- nical studies and materials (as may be deemed neces-	Access manage- ment				Potential Agree- ment
			sary to complete review)*	<ul> <li>Adherence to Built Form Re- quirements</li> </ul>				• Delegated Approval: Director
				<ul> <li>Landscape &amp; Streetscape re- quirements</li> </ul>				



PROPOSAL	TYPES OF DE- VELOPMENT	STANDARD SUBMISSION	POTENTIAL	REQUIRED CONTRIBUTIONS	POTENTIAL CONTRIBUTIONS	APPLICATION PROCESS	FEES	APPROVALS:
		REQUIREMENTS	SUBMISSION RE- QUIREMENTS	(As noted in Sec- tion 4.3 under Spe- cial Provisions)	(As noted in Sec- tion 4.3 under Spe- cial Provisions)			AUTHORITY, CONDITIONS and AGREEMENTS
B. Main Street North	Requirements: Secti	on 5.4						
i) Convert all or a portion of a residential use into		1) Letter of In- tent****	1) Elevation Draw- ings	• Dedication of right-of-way		Limited Review**	Base DP Fee	<ul> <li>Development</li> <li>Permit</li> </ul>
a non-residential use(s)		2) Combined site plan***	<ul> <li>2) Full site plan submission (site plan, grading plan, elevations, land- scape plan</li> <li>3) Supporting tech- nical studies and materials (as may be deemed neces- sary to complete review)*</li> </ul>	<ul> <li>Sustainable de- velopment require- ments</li> <li>Access manage- ment</li> <li>Adherence to Built Form Re- quirements</li> <li>Landscape &amp; Streetscape re- quirements</li> </ul>				<ul> <li>Potential Conditions</li> <li>Potential Agreement</li> <li>Delegated Approval: Director</li> </ul>
j) DP Amendments	1) DP Amendments for minor typo- graphical changes not otherwise cov- ered by Table 5-1.	1) Appropriate plans, depending on change	1) Supporting ma- terials and draw- ings as deemed necessary	• Dependent on situation	• Dependent on situation	Limited Review**	Amendment Fee	<ul> <li>Development Permit</li> <li>Potential Condi- tions</li> <li>Potential Agree- ment</li> </ul>
k) Variance Only	1) Only a varience is required	1) Letter of Intent	1) Plan, Elevations			Limited Review**	Variance Fee	<ul> <li>Development Permit</li> <li>Potential Condi- tions</li> <li>Delegated Ap- proval: Director</li> </ul>





PROPOSAL	TYPES OF DE- VELOPMENT	STANDARD SUBMISSION	POTENTIAL	REQUIRED CONTRIBUTIONS	POTENTIAL CONTRIBUTIONS	APPLICATION PROCESS	FEES	APPROVALS:
		REQUIREMENTS	SUBMISSION RE- QUIREMENTS	(As noted in Sec- tion 4.3 under Spe- cial Provisions)	(As noted in Sec- tion 4.3 under Spe- cial Provisions)			AUTHORITY, CONDITIONS and AGREEMENTS
B. Main Street North	n Requirements: Section	on 5.4						
I) Transition Ap- proval	1) Where a minor variance was ap- proved and condi- tions in process of being fulfilled when DP established	1) Letter of Intent	1) As required by Committee of Ad- justment approval	1) As required by Committee of Ad- justment approval		Limited Review**	No Fee	<ul> <li>Development Permit</li> <li>Potential Condi- tions</li> <li>Delegated Ap- proval: Director</li> </ul>
NOTES								
* supporting studies	and materials will be	required as per subm	ission requirements s	et out in the Official F	lan and Development	Permit By-Law. See	Table A1-1.	
** for description of	Application Process Ty	ypes see Table A1-3.						
*** combined site pla	an* is a plan which co	ntains typical site pla	n, grading/servicing p	lan and landscape inf	ormation, as the case	may be within one di	rawing. See Table A1-	2.
**** Letter of intent s	shall indicate proposed	d change, are of uses	, adherence to all app	licable requirements	(e.g. parking)			
	ly applies to those pro or site layout revisions							



#### 5.8 Main and Market Block Concept

#### 5.8.1. Concept Conformity

A general development concept was prepared to provide a framework for a landowner's group proposal for the lands shown on Figure 5-1. A development configuration as shown in Figures 5-1 to 5-5, is considered to conform in principle to the intent of the Main Street Development Permit System vision, regulations and guidelines in terms of building footprint and envelope, height and massing.

#### 5.8.2. Required Studies

Realization of this development concept is subject to the completion of a detailed technical review in conjunction with a Development Permit application, including any required plans, studies and reports.

#### 5.8.3. Other Site Concept Options

Other site and building configurations for these lands are possible under the framework set out in the Main Street North Development Permit System by-law.

#### 5.8.4. Road Widening Conveyances: Special Exception to Provisions

If land within the block shown in Figure 5-1 is required to be conveyed to the municipality for a future road widening along Thomas Street and/or Market Street, the provisions of the DPS By-law, including but not limited to the Regulations set out in Section 4.3.3, Section 5.8 and Figure 5-1 to Figure 5-5, the Urban Design Guidelines set out in Section 6.4.9, and Schedules shall continue to apply as if no conveyance had occurred to the block with the proviso that no encroachment of the building footprint into the public right of way shall be permitted, subject to the City's discretion.

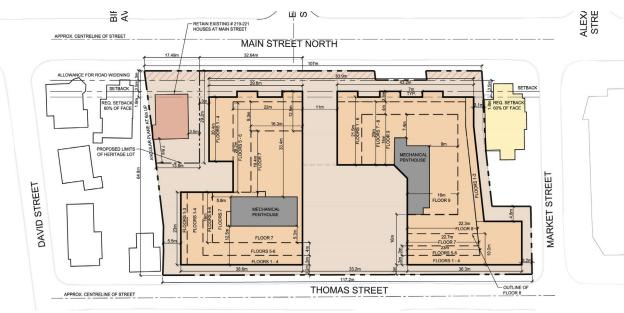
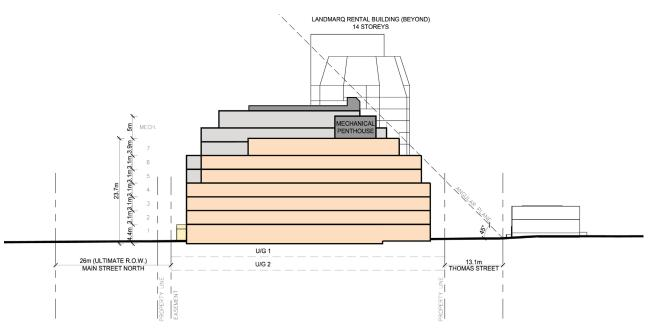


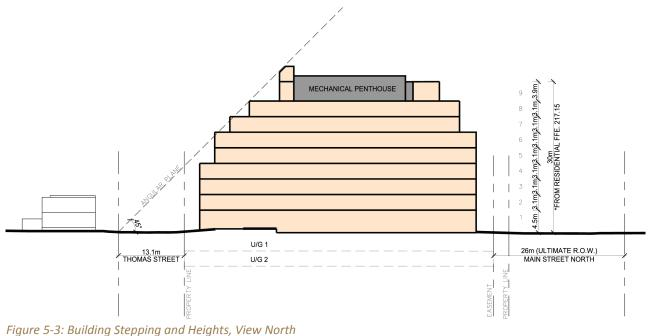
Figure 5-1: Ground Floor Building Footprint

5-17











5-19 📢

planning & infrastructure services, city of brampton

December 2015